Parks - Historical Patterns and Trends

Parks Classification by Levels of Crime and Calls

Through Latent Class Analysis (LCA) we identify subgroups of parks based on levels of P1 calls, community-generated calls during closing hours, violent crime, and community-generated calls during the weekend *at or within 100 feet of parks*. Four 'types' of parks are identified based on 2023 and 2024 YTD (up to 09/03) data. All reported counts are annual averages for the parks included in the given class:

| 2023 | P1 Calls | Calls Closing Hours | Violent Crime Events | Calls Weekend | # Parks |
|----------|----------|---------------------|----------------------|---------------|---------|
| High | 29.2 | 23 | 25 | 45 | 6 |
| Mid-High | 11 | 6 | 8 | 12 | 16 |
| Mid-Low | 5 | 3 | 4 | 6 | 47 |
| Low | 0.6 | 0.4 | 0.3 | 1 | 418 |

| 2024 | P1 Calls | Calls Closing Hours | Violent Crime Events | Calls Weekend | # Parks |
|----------|----------|---------------------|----------------------|---------------|---------|
| High | 10 | 11 | 16 | 19 | 5 |
| Mid-High | 4 | 3 | 6 | 6 | 18 |
| Mid-Low | 2 | 1 | 2 | 2 | 52 |
| Low | 0.2 | 0.1 | 0.3 | 0.4 | 412 |

Parks by Class

High Class

Alaskan Way Boulevard Cal Anderson Park Warren G. Magnuson Burke-Gilman Trail Lake Washington Blvd ▲ Bell Street Park Blvd ▼

Mid-High Class

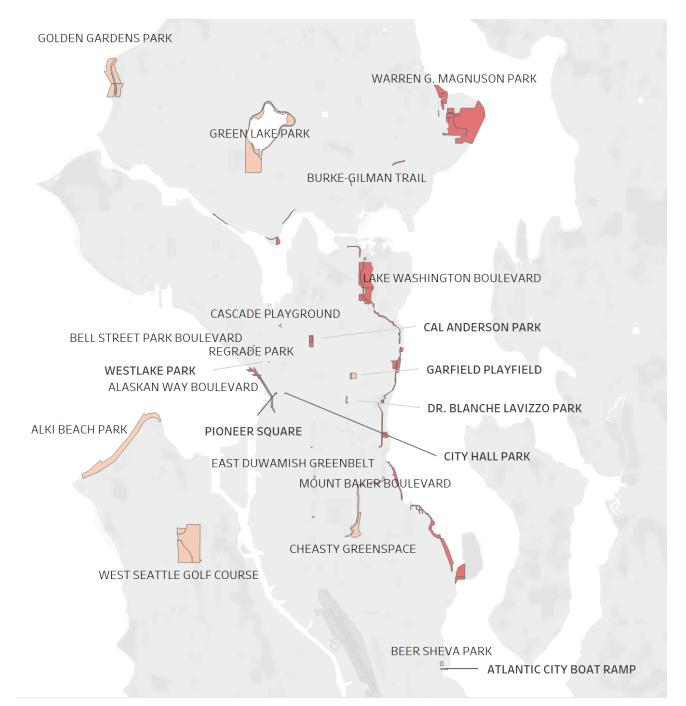
Dr. Blanche Lavizzo West Seattle Golf Course Pioneer Square Park Cheasty Greenspace Cascade Playground East Duwamish Greenbelt

Garfield Playfield Westlake Park Alki Beach Park City Hall Park Golden Gardens Mount Baker Blvd Beer Sheva Park Green Lake Park Regrade Park Atlantic City BR 🛆

Mid-Low: 46 parks – See Appendix

LOW: 419 parks – See Appendix

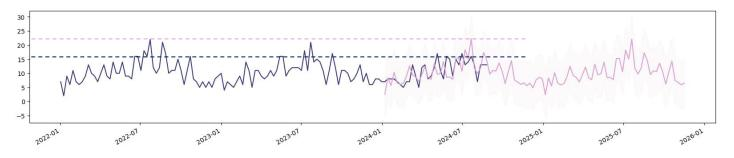
- ▲ Lake Washington Boulevard was assigned to the 'Mid-High' class based on 2023 data, while with 2024 data it was assigned to the 'High' class.
- ▼ Bell Street Park Boulevard was assigned to the 'High' class based on 2023 data, while with 2024 data it was assigned to the 'Mid-High' class.
- Atlantic Boat Ramp was assigned to the 'Mid-Low' class based on 2023 data, while with 2024 data it was assigned to the 'Mid-High' class.



Map of 'High' and 'Mid-High' Parks Color-Coded by Class

Seasonality

Violent crime (i.e., aggravated assault, homicide, robbery, and rape) at or within 100 feet of parks, visualized below, exhibits strong seasonality, with the highest counts occurring during the summer months. The dark purple trend below visualizes weekly counts of violent crime, while the pink line visualizes predicted values for 2024 and 2025. The predicted values for 2024, overlayed on actual counts, show that this year's summer peak was lower than expected. However, the trend also indicates that violent crime has started to rise earlier in the year.



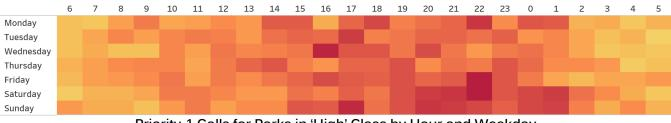
- Given historical data and seasonal trends, **July** shows the highest counts of violent crime in parks.
- Violent crime at or within 100 ft. of parks in the 'High' class peak at night (visualized below). Some incident/offense reports show midnight as the default offense start time, which might inflate the numbers of event occurred at this time. However, violent crime times tend to be reported more accurately than other types of crime.

| | 6 | 7 | 8 | 9 | 10 | 11 | 12 | 13 | 14 | 15 | 16 | 17 | 18 | 19 | 20 | 21 | 22 | 23 | 0 | 1 | 2 | 3 | 4 | 5 |
|-----------|---|---|---|---|----|----|----|----|----|----|----|----|----|----|----|----|----|----|---|---|---|---|---|---|
| Monday | | | | | | | | | | | | | | | | | | | | | | | | |
| Tuesday | | | | | | | | | | | | | | | | | | | | | | | | |
| Wednesday | | | | | | | | | | | | | | | | | | | | | | | | |
| Thursday | | | | | | | | | | | | | | | | | | | | | | | | |
| Friday | | | | | | | | | | | | | | | | | | | | | | | | |
| Saturday | | | | | | | | | | | | | | | | | | | | | | | | |
| Sunday | | | | | | | | | | | | | | | | | | | | | | | | |

Violent Crime Events for Parks in 'High' Class by Hour and Weekday

Hour of Day

- Most (~71%) community-generated calls are most common during opening hours (7 AM - 9 PM), especially assaults and thefts. However, burglary calls are more common in the early morning (before 10 AM).
- Although a small percentage of calls in parks, most 'Shots Fired' community-generated calls occur after 6 PM and before 3 AM.
- Priority-1 calls increase after 5 PM and go down after 10 PM.
- For parks in the 'High' class, priority-1 calls increase after 3 PM and go down after 1 AM.



Priority-1 Calls for Parks in 'High' Class by Hour and Weekday

Day of Week

• Overall crime peaks on Friday and Saturday and it's at its lowest Monday-Wednesday.

Appendix

| Parks in Mid-Low Class | Parks in Low Class |
|--------------------------------|--------------------------------|
| OTHELLO PARK | FLO WARE PARK |
| BRIGHTON PLAYFIELD | GREG DAVIS PARK |
| CHEASTY BOULEVARD | LAKERIDGE PARK |
| DUWAMISH HEAD GREENBELT | ALKI PLAYGROUND |
| GARFIELD TEEN LIFE CENTER | CAMP LONG |
| HAMILTON VIEWPOINT PARK | CHINATOWN/ID HUB URBAN VILLAGE |
| JUDKINS PARK AND PLAYFIELD | COLMAN PARK |
| KINNEAR PARK | DENNY PARK |
| PATHWAYS PARK | GERBER PARK |
| SAM SMITH PARK | KERRY PARK AND VIEWPOINT |
| UNION STATION SQUARE | KUBOTA GARDENS |
| WASHINGTON PARK AND ARBORETUM | LAKERIDGE PLAYGROUND |
| 17TH AVENUE NE CENTERSTRIP | MAPLE SCHOOL RAVINE |
| CAYTON CORNER PARK | POWELL BARNETT PARK |
| DISCOVERY PARK | PRENTIS I. FRAZIER PARK |
| DON ARMENI PARK | SOUTH DAY STREET PARK |
| GAS WORKS PARK | STANLEY SAYRES MEMORIAL PARK |
| GENESEE PARK AND PLAYFIELD | WALT HUNDLEY PLAYFIELD |
| HING HAY PARK | 6TH AVENUE NW POCKET PARK |
| HING HAY PARK ADDITION | 12TH AVE SQUARE PARK |
| JIM ELLIS FREEWAY PARK | 14TH AVENUE NW BOAT RAMP |
| JOHN C. LITTLE, SR. PARK | 48TH AVE SW/SW CHARLESTOWN ST |
| JUNCTION PLAZA PARK | 3001 E MADISON |
| KATIE BLACKS GARDEN | 8605 35TH AVE NE |
| LAKE CITY PARK | A. B. ERNST PARK |
| LAKE CITY URBAN HUB VILLAGE | ALBERT DAVIS PARK |
| LINCOLN PARK | ALICE BALL PARK |
| LONGFELLOW CREEK GREENSPACE | ALVIN LARKINS PARK |
| MADRONA PARK | AMY YEE TENNIS CENTER |
| MAGNOLIA BOULEVARD | ANDOVER PLACE |
| MOUNT BAKER PARK | ARAPAHOE TRIANGLE |
| NORTHEAST QUEEN ANNE GREENBELT | ARROYO HEIGHTS |
| PLYMOUTH PILLARS PARK | ARROYOS NATURAL AREA |
| PRATT PARK | ATLANTIC STREET PARK |
| QUEEN ANNE BOULEVARD | B.F. DAY PLAYGROUND |
| QUEEN ANNE SWIMMING POOL | BAGLEY VIEWPOINT |
| RAVENNA BOULEVARD | BAKER PARK ON CROWN HILL |

| ROXHILL PARK | BALLARD COMMONS PARK |
|-------------------------|--------------------------------|
| SPRUCE STREET MINI PARK | BALLARD CORNERS PARK |
| TILIKUM PLACE | BALLARD PLAYGROUND |
| UNIVERSITY HEIGHTS | BALLARD SWIMMING POOL |
| VOLUNTEER PARK | BANNER WAY TRIANGLES |
| WEST SEATTLE STADIUM | BAR-S PLAYGROUND |
| WOODLAND PARK | BAYVIEW PLAYGROUND |
| WOODLAND PARK ZOO | BEACON HILL PLAYGROUND |
| YESLER TERRACE PARK | BEACON PLACE |
| | BEAVER POND NATURAL AREA ON |
| | THORNTON CREEK |
| | BELLEVUE PLACE |
| | BELLTOWN COTTAGE PARK |
| | BELLTOWN P-PATCH |
| | BELMONT PLACE |
| | BELVEDERE PARK |
| | BELVOIR PLACE |
| | BENEFIT PLAYGROUND |
| | BENVENUTO VIEWPOINT |
| | BERGEN PLACE |
| | BHY KRACKE PARK |
| | BITTER LAKE OPEN SPACE PARK |
| | BITTER LAKE PLAYFIELD |
| | BLAINE PLACE |
| | BLAKELEY CRESCENT PARK |
| | BLUE DOG POND |
| | BLUE RIDGE CIRCLE |
| | BLUE RIDGE PLACES |
| | BOREN PARK |
| | BOREN PLACE |
| | BOYLSTON PLACE |
| | BRADNER GARDENS PARK |
| | BROADWAY HILL PARK |
| | BRYANT NEIGHBORHOOD PLAYGROUND |
| | BULLITT LIFE ESTATE |
| | CALIFORNIA PLACE |
| | CARKEEK PARK |
| | CARLETON CENTER |
| | CARLETON HIGHLANDS |
| | CASCADE PLACE |

| CATHERINE BLAINE JR HS |
|--------------------------------------|
| CEDAR PARK |
| |
| |
| CHARLES RICHEY SR VIEWPOINT |
| CHEASTY GREENSPACE: MT VIEW |
| CHINOOK BEACH PARK |
| CHINOOK PASSAGE NATURAL AREA ON |
| THORNTON CREEK |
| CHRISTIE PARK |
| CLEVELAND PLAYFIELD |
| COE PLAY PARK |
| COLLEGE STREET PARK |
| COLLEGE STREET RAVINE |
| COLMAN PLAYGROUND |
| COLUMBIA PARK |
| COMMODORE PARK |
| CONDON WAY CENTERSTRIP |
| CORLISS PLACE |
| CORMORANT COVE |
| COTTAGE GROVE PARK |
| COUNTERBALANCE PARK |
| COWEN PARK |
| CRESCENT PLACE |
| CROWN HILL GLEN |
| CROWN HILL PARK |
| DAEJEON PARK |
| DAHL (WALDO J.) PLAYFIELD |
| DAKOTA PLACE PARK |
| DAVID RODGERS PARK |
| DEARBORN PARK |
| DELRIDGE AND MYRTLE |
| DELRIDGE PLAYFIELD |
| DELRIDGE WETLAND |
| DEMONSTRATION GARDEN |
| DENNY BLAINE LAKE PARK |
| DENNY BLAINE PARK |
| DISCOVERY PARK BOULEVARD |
| DISCOVERY PARK TIDELANDS |
| DONNIE CHIN INTERNATIONAL CHILDREN'S |
| PARK |
| 17000 |

| DR. JOSE RIZAL PARK |
|---------------------------------------|
| DUWAMISH WATERWAY PARK |
| E.C. HUGHES PLAYGROUND |
| EAST MONTLAKE PARK |
| EAST PORTAL VIEWPOINT |
| EAST QUEEN ANNE PLAYGROUND |
| EAST GOLEN ANNE FLATOROOND |
| ELLA BAILEY PARK |
| EMMA SCHMITZ MEMORIAL OVERLOOK |
| ENDOLYNE PARK |
| ERCOLINI PARK |
| FAIRMOUNT PARK |
| |
| FAIRMOUNT PLAYGROUND FAIRVIEW PARK |
| |
| |
| FAUNTLEROY CREEK RAVINE |
| |
| |
| FIREHOUSE MINI PARK |
| FIRST HILL PARK |
| |
| FLICKER HAVEN NATURAL AREA ON |
| |
| FOSTER ISLAND (WASH. PARK) |
| FRED HUTCHINSON PLAYGROUND |
| FREMONT CANAL PARK |
| FREMONT PEAK PARK |
| FRINK PARK |
| FRITZ HEDGES WATERWAY PARK |
| FROULA PLAYGROUND |
| GEMENSKAP PARK |
| GEORGETOWN PLAYFIELD |
| GEORGETOWN PUMP STATION |
| GILMAN PLAYGROUND |
| GRAND ARMY CEMETERY |
| GREEN LAKE |
| GREENWOOD PARK |
| GREENWOOD TRIANGLE |
| HALLER LAKE COMMUNITY ST END |
| HARBOR PATROL |

| | HARRISON RIDGE GREENBELT |
|----------|-------------------------------------|
| | HARVARD-MILLER/ROANOKE ANNEX |
| | HELENE MADISON POOL |
| | HERRINGS HOUSE PARK (Tulaltx) |
| | HIAWATHA PLAYFIELD |
| | HIGHLAND DRIVE PARKWAY |
| | HIGHLAND PARK PLAYGROUND |
| | HIGHLAND PLACE |
| | HILLMAN P-PATCH |
| | HITTS HILL PARK |
| | HOMER HARRIS PARK |
| | HOMEWOOD NATURAL AREA ON THORNTON |
| | CREEK |
| | HORIUCHI PARK |
| <u> </u> | HORTON HILL CORRIDOR |
| | HOWELL PARK |
| | HUBBARD HOMESTEAD PARK |
| | HUNTER BOULEVARD |
| | HYDE PLACE |
| | I-5 COLONNADE |
| | I-90 LID: UNNAMED |
| | ID/CHINATOWN COMMUNITY CENTER |
| | INTERBAY ATHLETIC FIELD |
| | INTERBAY GOLF |
| | INTERBAY P-PATCH |
| | INTERLAKEN PARK |
| | INVERNESS RAVINE PARK |
| | JACKSON PARK GOLF COURSE |
| | JEFFERSON PARK |
| | JEFFERSON PARK GOLF COURSE |
| | JIMI HENDRIX PARK |
| | JUDGE CHARLES M. STOKES OVERLOOK |
| | JULIA LEE'S PARK |
| | KERRY PARK (FRANKLIN PLACE) |
| | KEYSTONE PLACE |
| | KILBOURNE PARK |
| | KINGFISHER NATURAL AREA ON THORNTON |
| | CREEK |
| | KINNEAR PLACE |
| | KIRKE PARK |
| | |

| KIWANIS MEMORIAL PRESERVE PARK |
|---------------------------------|
| KIWANIS RAVINE OVERLOOK |
| KOBE TERRACE |
| KUBOTA GARDENS NATURAL AREA |
| |
| LAKE PEOPLE PARK (XACUA'BS) |
| LAKE UNION PARK |
| |
| |
| LAKEWOOD MOORAGE |
| |
| |
| |
| |
| |
| LANGSTON HUGHES ANNEX |
| LANGSTON HUGHES CULTURAL ARTS |
| LAURELHURST PLAYFIELD |
| LAURELHURST RECREATION CENTER |
| LAURELHURST TRIANGLE |
| LAVILLA MEADOWS NATURAL AREA ON |
| THORNTON CREEK |
| LAWTON PARK |
| LESCHI PARK |
| LESCHI PARK AND SOUTH MOORAGE |
| LESCHI-LAKE DELL NATURAL AREA |
| LEWIS PARK |
| LICORICE FERN NATURAL AREA ON |
| THORNTON CREEK |
| LICTON SPRINGS PARK |
| LINDEN ORCHARD PARK |
| LITTLE BROOK CREEK NATURAL AREA |
| LITTLE BROOK PARK |
| LLANDOVER WOODS GREENSPACE |
| LONGFELLOW CREEK NATURAL AREA |
| LOWERY C. "POP" MOUNGER POOL |
| LOWMAN BEACH PARK |
| LOYAL HEIGHTS PLAYFIELD |
| LYNN STREET MINI PARK |
| MACLEAN PARK |
| MADISON PARK |

| MADISON PARK NORTH BEACH |
|---|
| MADRONA BRIAR PATCH |
| MADRONA PLAYGROUND |
| MADRONA RAVINE |
| MAGNOLIA GREENBELT |
| MAGNOLIA MANOR PARK |
| MAGNOLIA PARK |
| MAGNOLIA FARR MAGNOLIA TIDELANDS PARK |
| MAGNOLIA TIDELANDS PARK MAPLE LEAF COMMUNITY GARDEN |
| MAPLE LEAF RESERVOIR PARK |
| MAPLE LEAF RESERVOIR FARK MAPLE SPRINGS NATURAL AREA |
| MAPLE SPRINGS NATORAL AREA MAPLE WOOD PLAYFIELD |
| |
| MARRA-DESIMONE PARK |
| |
| MARTHA WASHINGTON PARK |
| MARTIN LUTHER KING JR MEMORIAL |
| MARVINS GARDEN |
| MATTHEWS BEACH PARK |
| MAYFAIR PARK |
| MCGILVRA BOULEVARD |
| MCGILVRA PLACE |
| MCGRAW SQUARE |
| ME-KWA-MOOKS NATURAL AREA |
| ME-KWA-MOOKS PARK |
| MEADOWBROOK PLAYFIELD |
| MEADOWBROOK TEEN LIFE CENTER |
| MERIDIAN PLAYGROUND |
| MILLER TRIANGLE |
| MINERAL SPRINGS PARK |
| MOCK CREEK RAVINE |
| MONTLAKE BOULEVARD |
| MONTLAKE PLAYFIELD |
| MORGAN JUNCTION PARK |
| MOUNT CLAIRE PARK |
| MT BAKER RIDGE VIEWPOINT |
| MYRTLE EDWARDS PARK |
| MYRTLE RESERVOIR PARK |
| NANTES PARK |
| NE 60TH STREET PARK |
| |

| NORAS WOODS |
|-------------------------------------|
| NORTH BEACH PARK |
| NORTH BEACH RAVINE: 30TH NW NATURAL |
| AREA |
| NORTH LESCHI MOORAGE |
| NORTH PARK SHOPS |
| NORTH PASSAGE POINT PARK |
| NORTHACRES PARK |
| NORTHGATE COMMUNITY CENTER |
| NORTHGATE PARK |
| NORTHLAKE PARK |
| NW 60TH STREET VIEWPOINT |
| OBSERVATORY COURTS |
| OCCIDENTAL SQUARE |
| OPEN WATER PARK |
| ORCHARD STREET RAVINE |
| OXBOW PARK |
| PARK HOME CIRCLE |
| PARKMONT PLACE |
| PARSONS GARDENS |
| PELLY PLACE NATURAL AREA |
| PENDLETON MILLER PLAYFIELD |
| PEPPIS PLAYGROUND |
| PICARDO (RAINIE) P-PATCH |
| PIERS 62 AND 63 |
| PIGEON POINT |
| PINEHURST PLAYGROUND |
| PINEHURST POCKET PARK |
| PIPERS CREEK NATURAL AREA |
| PLUM TREE PARK |
| PREFONTAINE PLACE |
| PRITCHARD ISLAND BEACH |
| PUGET BOULEVARD |
| PUGET CREEK EDIBLE PARK |
| PUGET CREEK GREENSPACE |
| PUGET CREEK NATURAL AREA |
| PUGET PARK |
| PUGET RIDGE PLAYGROUND |
| QUEEN ANNE BOWL PLAYFIELD |
| RAINBOW POINT |

| RAINIER BEACH COMMUNITY CENTER |
|--|
| |
| RAINIER BEACH PLAYFIELD |
| RAINIER BEACH URBAN FARM AND WETLANDS |
| RAINIER PLACE |
| |
| |
| |
| |
| RAVENNA WOODS |
| RAVENNA-ECKSTEIN PARK |
| RIVERVIEW PLAYFIELD |
| ROANOKE PARK |
| ROANOKE STREET MINI PARK |
| ROGERS PLAYGROUND |
| ROOSEVELT LAND-BANK SITE |
| ROSS PLAYGROUND |
| ROTARY VIEWPOINT |
| S.W. COMMUNITY CENTER AND POOL |
| SACAJAWEA PLAYGROUND |
| SALMON BAY PARK |
| SANDEL PLAYGROUND |
| SCHMITZ BOULEVARD |
| SCHMITZ PRESERVE PARK |
| SEACREST PARK |
| SEATTLE AQUARIUM |
| SEOLA BEACH GREENBELT |
| SEOLA PARK |
| SEVEN HILLS PARK |
| SEWARD PARK |
| SIERRA PLACE |
| SMITH COVE PARK |
| SOLSTICE PARK |
| SOUNDVIEW PLAYFIELD |
| SOUNDVIEW TERRACE |
| SOUTH PARK MEADOW |
| SOUTH PARK PLAYGROUND |
| SOUTH PARK PLAZA |
| SOUTH PASSAGE POINT PARK |
| SPRING STREET MINI PARK |
| ST MARKS GREENBELT |
| |

| STEVENS PLACE |
|--------------------------------|
| |
| STEVENS TRIANGLE |
| STIM BULLITT NATURAL AREA |
| STREISSGUTH GARDENS |
| STURGUS PARK |
| |
| |
| SUMMIT SLOPE PARK |
| SUN PARK |
| SUNNYSIDE AVE N BOAT RAMP |
| SUNSET HILL PARK |
| SUNSET PLACE |
| SW QUEEN ANNE GREENBELT |
| T.T. MINOR PLAYGROUND |
| TASHKENT PARK |
| TAYLOR CREEK HEADWATERS |
| TERRY PETTUS PARK |
| THAYER PLACE |
| THOMAS C. WALES PARK |
| THOMAS STREET GARDENS |
| THOMAS STREET MINI PARK |
| THORNDYKE PARK |
| THORNTON CREEK ADDITION: NORTH |
| BRANCH |
| THORNTON CREEK NATURAL AREA: |
| 25TH/95TH |
| THYME PATCH PARK |
| TROLL'S KNOLL PARK |
| TROLLEY HILL PARK |
| TRUDYS TRIANGLE |
| TWELFTH AVENUE SOUTH VIEWPOINT |
| TWELFTH WEST AND W HOWE PARK |
| UNION BAY BOGLANDS #1 |
| UNION BAY BOGLANDS #2 |
| UNIVERSITY CIRCLE |
| UNIVERSITY LAKE SHORE PLACE |
| UNIVERSITY PLAYGROUND |
| URBAN TRIANGLE PARK |
| URSULA JUDKINS VIEWPOINT |
| VAN ASSELT PLAYGROUND |
| |

| VICTOR STEINBRUECK PARK |
|----------------------------------|
| VICTORY CREEK CONFLUENCE NATURAL |
| AREA ON TC |
| VICTORY CREEK PARK |
| VICTORY HEIGHTS PLAYGROUND |
| VIEW RIDGE PLAYFIELD |
| VIRETTA PARK |
| VIRGIL FLAIM PARK |
| VOLUNTEER PARKWAY |
| WALLINGFORD PLAYFIELD |
| WALLINGFORD STEPS |
| WARD SPRINGS PARK |
| WASHINGTON PARK |
| WASHINGTON PARK - JAPANESE GDN |
| WATERFRONT PARK |
| WATERWAY 19 |
| WATTON LIFE ESTATE |
| WEBSTER PARK |
| WEDGWOOD SQUARE |
| WEST CENTRAL GROUNDS MAINTENANCE |
| WEST DUWAMISH GREENBELT |
| WEST EWING MINI PARK |
| WEST MAGNOLIA PLAYFIELD |
| WEST MONTLAKE PARK |
| WEST QUEEN ANNE PLAYFIELD |
| WEST SEATTLE JUNCTION |
| WESTBRIDGE SHOPS |
| WESTCREST PARK |
| WESTLAKE GREENBELT |
| WESTLAKE SQUARE |
| WILLIAM GROSE PARK |
| WILLIAMS PLACE |
| WOLF CREEK RAVINE NATURAL AREA |
| YORK PARK |
| YORK PLAYGROUND |